# DEPARTMENT OF AGRICULTURE, WATER AND THE ENVIRONMENT

Document 1

**To:** Kim Farrant, Acting Assistant Secretary, Environment Assessments Queensland and Sea Dumping Branch (for decision)

Approval Decision Brief (recommendation report) – Residential Development, 357 Ripley Road, Ripley, Qld (EPBC 2019/8539)

**Timing:** 16 November 2020 - Statutory timeframe.

#### Recommendation/s:

 Consider information in this brief, the proposed approval briefing package, including the recommendation report, the final Preliminary Documentation and attachments, at Attachment A.

# Considered / please discuss

2. Consider the responses to the invitation for comment on the proposed decision at Attachment B.

# Considered / please discuss

3. Approve, for each controlling provision, the action as summarised in the table below.

## Approved / Not approved

4. Agree to attach the conditions of approval as set out in <a href="Attachment C">Attachment C</a>.

Agreed / Not agreed

5. Sign the notice of your decision at Attachment C.

# Signed / Not signed

6. If you agree to 3 and 4, accept the reasoning in the Departmental briefing package as the reasons for your decision.

### Accepted / Please discuss

7. Sign the letters at <u>Attachment D</u> advising the person proposing to take the action, and other relevant parties, of your decision.

Signed / Not signed

Summary of recommendations on each controlling provision:					
Controlling Provisions	Recommendation				
for the action	Approve	Refuse to Approve			
Listed threatened species and communities (ss 18, 18A)	Approve				
Kim Farrant Acting Assistant Secretary Environment Assessments Queensland and Sea Dump Branch Comments:	Date: <b>Ding</b>				

# **Key Points:**

- 1. HB Doncaster Pty Ltd (the proponent) proposes to construct a residential subdivision and associated infrastructure at 357 Ripley Road, Ripley, Queensland.
- If approved, the proposed action will result in the loss of 56.2 ha of habitat critical to the survival of the listed vulnerable Koala (*Phascolarctos cinereus* – *combined populations of Qld, NSW and the ACT*) and the listed vulnerable Grey-headed Flying-fox (*Pteropus poliocephalus*).

### **Background**

- 3. On 8 October 2020, as recommended in the proposed approval decision brief (Attachment A), a delegate of the Minister proposed to approve the proposed action under the Environment Protection and Biodiversity Conservation Act 1999 (EPBC Act).
- 4. Under section 130 and 133 of the EPBC Act, you are now required to decide whether to approve the proposed action, and if you decide to approve it, what conditions you will attach to the approval under section 134 of the EPBC Act.
- 5. Unless otherwise stated in this brief, the matters for consideration and factors to be taken into account for your decision remain as set out in the proposed approval decision brief (Attachment A).

### Consultation:

6. On 8 October 2020, as recommended in the proposed approval decision brief (Attachment A), a delegate of the Minister wrote to the following persons seeking comments on the proposed decision:

- s. 47F(1) , Group Director, HB Doncaster Pty Ltd; and
- Mr Chris Loveday, Director, Impact Assessment and Operational Support, Queensland Department of Environment and Science.
- 7. Comments were invited from the proponent and the Queensland Department of Environment and Science between 8 October 2020 and 22 October 2020.
- 8. The Department's Environmental Audit and Post Approvals sections were also consulted on the proposed conditions.
- 9. The outcome of the consultation is as follows and responses to the proposed decision are at Attachment B.

Designated proponent comments

10. On 12 and 19 October 2020, the proponent responded s. 47G(1)(b)

11. The Department provided an updated copy of the decision notice on 19 October 2020, containing responses to the changes requested by the proponent.

12. s. 47G(1)(b)

13. A summary of the requested changes and the Department's response is provided at Attachment E1.

14. On 29 October 2020, the Department made the requested changes, and provided the proponent with a revised copy of the decision notice. On the same day, the proponent formally agreed to and accepted all changes.

State and Commonwealth Minister comments

15. On 22 October 2020, the Queensland Department of Environment and Science (DES) responded with comments on the proposed decision notice (<u>Attachment B4</u>). The comments were prepared by the Koala Assessment and Compliance Team (KACT).

16. s. 47B(a)

17. s. 47C(1)

#### Internal consultation

- 18. The Department's Environmental Audit and Post Approvals sections were consulted on the proposed conditions. Due to the minor nature of the proposed changes to conditions, further consultation on the final conditions was not required.
- 19. The Species Information and Policy section have also been consulted on relevant recovery plans, threat abatement plans, and conservation advices. s. 47C(1)

s. 47C(1)

# Conclusion:

22. The Department recommends that the approval has effect until 31 December 2045 to allow a sufficient period to effectively implement the proposed approval conditions and for the proponent to ensure the required ecological outcomes are achieved.

23. The Department considers that impacts to matters of national environmental significance will not be unacceptable provided the action is undertaken in accordance with the recommended approval conditions at <a href="https://example.com/attachment">Attachment C</a>.

- 24. The Department considers the conditions of approval represent a convenient method of achieving strong environmental outcomes and managing key risks, and recommends that you approve the proposed action subject to the conditions at <a href="Attachment C">Attachment C</a>.
- 25. Letters advising the proponent and Queensland Department of Environment and Science are provided at <u>Attachment D</u> for your signature.
- 26. The final decision will be made publicly available on the Department's website.

s. 22(1)(a)(ii)

Director Queensland South Assessments Section Environment Assessments Queensland and Sea

Dumping Branch Ph: s. 22(1)(a)(ii) 2 November 2020 s. 22(1)(a)(ii)

Queensland South Assessments Section

Ph: s. 22(1)(a)(ii)

#### **ATTACHMENTS**

A: Signed Proposed Approval Decision Package (including recommendation report)

B: Responses to invitation for comment on proposed decision

B1: Proponent comments received 12 October 2020

B2: Proponent comments received 19 October 2020

B3: Proponent comments received 29 October 2020

B4: DES comments received 22 October 2020

C: Notice of decision - FOR SIGNATURE

D: Letters to relevant parties

D1: Letter to proponent - FOR SIGNATURE

D2: Letter to DES - FOR SIGNATURE

E: Proposed changes to decision notice

E1: Summary of changes to the proposed decision notice

E2: Decision notice – track-changes version

F: Approved conservation advice

- G: Consultation with Species Listing Information and Policy section
  - G1: Statutory documents check dated 23 September 2020
  - G2: EPBC Act Species and Ecological Communities Weekly Report dated 30 October 2020

#### 7

# DEPARTMENT OF AGRICULTURE, WATER AND THE ENVIRONMENT

**To:** Richard Miles, Acting Assistant Secretary, Assessments Queensland and Sea Dumping Branch (for decision)

Document 1A

Proposed Approval Decision Brief (recommendation report) – Residential Development, 357 Ripley Road, Ripley, Qld (EPBC 2019/8539)

**Timing:** The final decision is due on 26 October 2020.

### **Recommendations:**

1. Consider the recommendation report at Attachment A.




2. Consider the finalised preliminary documentation at <u>Attachment C</u> and other attachments to this brief.



3. Agree that the recommended decision on page 1 of the recommendation report (Attachment A), and summarised in the table below, reflects your proposed decision.



4. Agree, under section 130(1A) of the *Environment Protection and Biodiversity Conservation Act 1999* (EPBC Act), to extend the timeframe for making a decision on whether or not to approve the proposed action.



5. Agree to extend the decision date by 5 business days to 2 November 2020 under section 130(1A) of the EPBC Act.



6. Sign the letters at <u>Attachment D</u> to consult the proponent and relevant State Minister on your proposed decision, and, in accordance with s130(4) of the EPBC Act, to inform the proponent of your decision to extend the timeframe.



7. Sign the Notice of extension to timeframe at Attachment H, which will be published.



8. Agree to not publish the proposed decision at <u>Attachment B</u> on the internet for public comment.



Controlling Provisions	Recommendation		
for the action	Approve	Refuse to Approve	
isted threatened species and communities (ss 18, 18A)	Approved		
s. 47F(1)			
Richard Miles	Date: 8 Octo	ober 2020	
Richard Miles Acting Assistant Secretary Assessments Queensland and Sea Dumping Branch	Date: 8 Octo	bber 2020	

# **Key Points:**

- 1. HB Doncaster Pty Ltd (the person proposing taking the action and also the proponent) propose to construct a residential subdivision and associated infrastructure at 357 Ripley Road, Ripley, Queensland.
- 2. The proposed site is approximately 56.2 hectares (ha) in size. The land tenure is freehold and is located in the Ripley Valley Priority Development Area within the Ipswich City Council Local Government Area. The proposed site has a 'future urban' land use zoning.
- 3. The proposed action will consist of:
  - a 52.88 ha development footprint which will be cleared and developed for approximately 583 residential dwellings with supporting infrastructure including a neighbourhood centre and community facilities centre, roads and greenspace; and
  - b. an area of approximately 3.312 ha in size being retained and rehabilitated, and to provide open space amenity.
- 4. s. 47C(1)
- 5. s. 47C(1)

6. s. 47C(1)

# Background:

7. On 24 December 2019, a delegate of the Minister determined the proposed action to be a controlled action due to likely significant impacts on listed threatened species and communities (section 18 & section 18A). On the same day it was determined that the proposed action would be assessed by preliminary documentation.

- 8. In accordance with section 95A of the *Environmental Protection and Biodiversity Conservation Act 1999 (Cth)* (EPBC Act), the proponent published the draft preliminary documentation for public comment from 12 August 2020 to 24 August 2020 for a period of 10 business days. No public comments were received.
- 9. The stage 3 and 4 cost recovery payments were received on 12 August 2020.
- 10. On 28 August 2020, the proponent submitted the final preliminary documentation (Attachment C) to the Department, at which point the 40 business-day timeframe to make an assessment decision commenced. The statutory timeframe to make a final assessment decision expires on 26 October 2020.
- 11. On 31 August 2020, the proponent published a notice advertising the preliminary documentation for information in accordance with subsection 95B(2) of the EPBC Act, for a period of 10 business days.

s. 47C(1)

Dublic	cuhmiccione	on assessment	documents
Public:	SUDMISSIONS	on assessment	cocuments

Number	0	For	N/A	Against	N/A	Not specified	N/A
--------	---	-----	-----	---------	-----	---------------	-----

16. The preliminary documentation was published for a period of 10 business days from 12 August 2020 to 24 August 2020. No public comments were received.

### Consultation:

17. Before deciding whether or not to approve the proposed action, you are required under Sections 131 and 131AA of the EPBC Act to consult with the person proposing to take the action and any other minister you, as the delegate of the Minister, believe has administrative responsibilities relating to the action. The Department recommends you consult with:

- s. 47F(1) , Group Director, HB Doncaster Pty Ltd; and
- Mr Chris Loveday, Director, Impact Assessment and Operational Support, Department of Environment and Science.

Letters are at Attachment D for your signature.

18. The Species Information and Policy Section has been consulted on relevant recovery plans, threat abatement plans and conservation advices (Attachment F1). s. 47C(1)

19. The Office of Compliance and Post Approvals Section were also consulted on the proposed conditions of approval and the environmental history of the proponent (<u>Attachment F2</u>). These comments have been considered and included in the proposed conditions of approval.

#### Extension to timeframe

- 20. The Department recommends that the relevant period in which the Minister (or delegate) must make a decision about whether or not to approve the proposed action be extended by 5 business days to 2 November 2020 s. 47C(1)
- 21. Section 130(1A) of the EPBC Act allows the Minister or delegate to specify and longer period for making a decision, in which case the Minister or the Delegate is required under s130(4) to give a copy of the notification to the person proposing to take the action and publish the notice. s. 47C(1)

22. If you agree with the recommendation to extend the decision timeframe under section 130(1A), please sign and date the Notice at Attachment H, which will be published. s. 47F(1)

s. 22(1)(a)(ii)

s. 22(1)(a)(ii) s. 22(1)(a)(ii)

Queensland South and Sea Dumping Section Assessments Queensland and Sea Dumping Branch

Ph: s. 22(1)(a)(ii)

ATTACHMENTS

A: Recommendation report

B: Proposed approval decision

C: Finalised preliminary documentation

D: Letters

D1: Letter to proponent

D2: Letter to Qld Minister

E: Current ERT Report - 27 September 2020

F: Line area advice

F1: Consultation with Species Listing Information and Policy section – 23 September 2020

F2: Consultation with Compliance section – 16 September 2020

G: Conservation advice - Koala


H: Notice of Extension to timeframe

I: Department offset assessment - Koala and Grey-headed Flying-fox

s. 22(1)(a)(ii)

Queensland South and Sea Dumping Section

Ph: s. 22(1)(a)(ii)
















































































EPBC Ref: 2019/8539

s. 47F(1)
Group Director
HB Doncaster Pty Ltd
727 Collins Street

DOCKLANDS VIC 3008

Dear s. 47F(1)

#### Invitation to comment on proposed approval decision Residential Development, 357 Ripley Road, Ripley, Qld (EPBC 2019/8539)

I am writing to you in relation to your proposal to develop a residential subdivision and associated infrastructure at 357 Ripley Road, Ripley, Queensland (Proposed Action). The Proposed Action was referred and assessed under the *Environment Protection and Biodiversity Conservation Act 1999* (EPBC Act) for its impacts on listed threatened species and communities (sections 18 & 18A).

I am proposing to approve the Proposed Action subject to conditions.

My proposed decision of approval is attached. In accordance with the EPBC Act, I invite you to provide comments on my proposed decision of approval, including the conditions which I propose to attach, within 10 business days of the date of this letter.

Furthermore, under section 130(1A) of the EPBC Act, the Minister may specify a longer period for the purposes of making a decision on whether or not to approve a controlled action. As a delegate of the Minister, I am writing to also inform you that the timing for a decision on approval for the above listed action has been extended by 5 business days to 2 November 2020.

Comments on the proposed decision or any questions about the assessment process may be directed to the project manager, s. 22(1)(a)(ii) , by email to s. 22(1)(a)(ii) @environment.gov.au, or telephone s. 22(1)(a)(ii) and quote the EPBC reference number shown at the beginning of this letter.

Yours sincerely

s. 47F(1)

Richard Miles \*
Acting Assistant Secretary
Environment Assessments Queensland and Sea Dumping Branch
8 October 2020



EPBC Ref: 2019/8539

Mr Chris Loveday
Director
Impact Assessment and Operational Support
Department of Environment and Science
GPO Box 2454
BRISBANE QLD 4001

Dear Mr Loveday

#### Invitation to comment on proposed approval decision Residential Development, 357 Ripley Road, Ripley, Qld (EPBC 2019/8539).

I am writing to you in relation to your proposal to develop a residential subdivision and associated infrastructure at 357 Ripley Road, Ripley, Queensland (Proposed Action). The Proposed Action was referred and assessed under the *Environment Protection and Biodiversity Conservation Act 1999* (EPBC Act) for its impacts on listed threatened species and communities (sections 18 & 18A).

I am proposing to approve this proposal. My proposed decision is attached.

I understand that you may have administrative responsibilities relating to the action. I invite you to provide comments on my proposed decision within 10 business days of the date of this letter, including on any matters of economic or social concern that should be considered consistent with the principles of ecologically sustainable development.

Comments on the proposed decision or any questions about the assessment process may be directed to the project manager, s. 22(1)(a)(ii) , by email to s. 22(1)(a)(ii) @environment.gov.au, or telephone s. 22(1)(a)(ii) and quote the EPBC reference number shown at the beginning of this letter.

Yours sincerely

s. 47F(1)

Richard Miles
Acting Assistant Secretary
Assessments Queensland and Sea Dumping Branch
8 October 2020

# **EPBC Act Protected Matters Report**

This report provides general guidance on matters of national environmental significance and other matters protected by the EPBC Act in the area you have selected. Please see the caveat for interpretation of information provided here.

2019/8539 2km buffer

Report created: 27/09/2020 08:48:28

**Summary** 

**Details** 

Matters of NES
Other Matters Protected by the EPBC Act
Extra Information

Caveat

**Acknowledgements** 



This map may contain data which are ©Commonwealth of Australia (Geoscience Australia), ©PSMA Australia Limited



## Matters of National Environment Significance

World Heritage Properties:	None
National Heritage Places:	None
Ramsar Wetlands:	1
Great Barrier Reef Marine Park:	None
Commonwealth Marine Area:	None
Threatened Ecological Communities:	5
Threatened Species:	31

# Other Matters Protected by the EPBC Act

Commonwealth Lands:	None
Commonwealth Heritage Places:	None
Listed Marine Species:	21
Whales and Other Cetaceans:	None
Critical Habitats:	None
Commonwealth Reserves Terrestrial:	None
Australian Marine Parks:	None

## Extra Information

This part of the report provides information that may also be relevant to the area you have

State and Territory Reserves:	None
Regional Forest Agreements:	None
Invasive Species:	31
Nationally Important Wetlands:	None
EPBC Act Referrals:	15
Key Ecological Features (Marine):	None



### Matters of National Environmental Significance

Wetlands of International Importance (Ramsar Wetlands)	[Resource Information]
Name	Proximity
Moreton bay	40 - 50km upstream from Ramsar site

### **Threatened Ecological Communities**

[Resource Information]

For threatened ecological communities where the distribution is well known, maps are derived from recovery plans, State vegetation maps, remote sensing imagery and other sources. Where threatened ecological community distributions are less well known, existing vegetation maps and point location data are used to produce indicative distribution maps.

Status of Vulnerable, Disallowed and Ineligible are not MNES under the EPBC Act.

Name	Status	Type of Presence
Coastal Swamp Oak (Casuarina glauca) Forest of New South Wales and South East Queensland ecological community	Endangered	Community may occur within area
Lowland Rainforest of Subtropical Australia	Critically Endangered	Community may occur within area
Poplar Box Grassy Woodland on Alluvial Plains	Endangered	Community may occur within area
Swamp Tea-tree (Melaleuca irbyana) Forest of South- east Queensland	Critically Endangered	Community likely to occur within area
White Box-Yellow Box-Blakely's Red Gum Grassy Woodland and Derived Native Grassland	Critically Endangered	Community may occur within area

### **Threatened Species**

[Resource Information]

Status of Conservation Dependent and Extinct are not MNES under the EPBC Act. Number is the current name ID.

Current Scientific Name	Status	Type of Presence
BIRD		
Anthochaera phrygia		
Regent Honeyeater [82338]	Critically Endangered	Foraging, feeding or related behaviour may occur within
		area

Current Scientific Name	Status	Type of Presence
Botaurus poiciloptilus Australasian Bittern [1001]	Endangered	Species or species habitat likely to occur within area
Calidris ferruginea Curlew Sandpiper [856]	Critically Endangered	Species or species habitat may occur within area
Erythrotriorchis radiatus Red Goshawk [942]	Vulnerable	Species or species habitat likely to occur within area
Falco hypoleucos Grey Falcon [929]	Vulnerable	Species or species habitat likely to occur within area
Geophaps scripta scripta Squatter Pigeon (southern) [64440]	Vulnerable	Species or species habitat may occur within area
Grantiella picta Painted Honeyeater [470]	Vulnerable	Species or species habitat may occur within area
Hirundapus caudacutus White-throated Needletail [682]	Vulnerable	Species or species habitat known to occur within area
Lathamus discolor Swift Parrot [744]	Critically Endangered	Species or species habitat likely to occur within area
Numenius madagascariensis Eastern Curlew, Far Eastern Curlew [847]	Critically Endangered	Species or species habitat may occur within area
Rostratula australis Australian Painted Snipe [77037]	Endangered	Species or species habitat known to occur within area
Turnix melanogaster Black-breasted Button-quail [923]	Vulnerable	Species or species habitat likely to occur within area
INSECT		

Current Scientific Name	Status	Type of Presence
Argynnis hyperbius inconstans Australian Fritillary [88056]	Critically Endangered	Species or species habitat may occur within area
MAMMAL		
Chalinolobus dwyeri Large-eared Pied Bat, Large Pied Bat [183]	Vulnerable	Species or species habitat likely to occur within area
Dasyurus hallucatus Northern Quoll, Digul [Gogo-Yimidir], Wijingadda [Dambimangari], Wiminji [Martu] [331]	Endangered	Species or species habitat may occur within area
Dasyurus maculatus maculatus (SE mainland population Spot-tailed Quoll, Spotted-tail Quoll, Tiger Quoll (southeastern mainland population) [75184]	on) Endangered	Species or species habitat likely to occur within area
Petauroides volans Greater Glider [254]	Vulnerable	Species or species habitat may occur within area
Petrogale penicillata Brush-tailed Rock-wallaby [225]	Vulnerable	Species or species habitat likely to occur within area
Phascolarctos cinereus (combined populations of Qld, Koala (combined populations of Queensland, New South Wales and the Australian Capital Territory) [85104]	NSW and the ACT) Vulnerable	Species or species habitat known to occur within area
Potorous tridactylus tridactylus Long-nosed Potoroo (SE Mainland) [66645]	Vulnerable	Species or species habitat may occur within area
Pteropus poliocephalus Grey-headed Flying-fox [186]	Vulnerable	Roosting known to occur within area
PLANT		
Arthraxon hispidus Hairy-joint Grass [9338]	Vulnerable	Species or species habitat may occur within area
Bosistoa transversa Three-leaved Bosistoa, Yellow Satinheart [16091]	Vulnerable	Species or species habitat likely to occur within area

Current Scientific Name	Status	Type of Presence 58
Dichanthium setosum bluegrass [14159]	Vulnerable	Species or species habitat likely to occur within area
Fontainea venosa [24040]	Vulnerable	Species or species habitat may occur within area
Notelaea ipsviciensis Cooneana Olive [81858]	Critically Endangered	Species or species habitat may occur within area
Notelaea Iloydii Lloyd's Olive [15002]	Vulnerable	Species or species habitat likely to occur within area
Samadera bidwillii Quassia [29708]	Vulnerable	Species or species habitat likely to occur within area
Thesium australe Austral Toadflax, Toadflax [15202]	Vulnerable	Species or species habitat may occur within area
REPTILE		
Delma torquata Adorned Delma, Collared Delma [1656]	Vulnerable	Species or species habitat may occur within area
Furina dunmalli Dunmall's Snake [59254]	Vulnerable	Species or species habitat may occur within area
Migratory Species		[ Resource Information ]
Current Scientific Name	Threatened	Type of Presence
Migratory Marine Birds	····· oatorioa	. )   0 0 1 1 10001100
Apus pacificus Fork-tailed Swift [678]		Species or species habitat likely to occur within area
Migratory Terrestrial Species		
Cuculus optatus Oriental Cuckoo, Horsfield's Cuckoo [86651]		Species or species habitat may occur within area

Current Scientific Name	Threatened	Type of Presence
Hirundapus caudacutus White-throated Needletail [682]	Vulnerable	Species or species habitat known to occur within area
Monarcha melanopsis Black-faced Monarch [609]		Species or species habitat known to occur within area
Motacilla flava Yellow Wagtail [644]		Species or species habitat may occur within area
Myiagra cyanoleuca Satin Flycatcher [612]		Species or species habitat known to occur within area
Rhipidura rufifrons Rufous Fantail [592]		Species or species habitat known to occur within area
Symposiachrus trivirgatus as Monarcha trivirgatus Spectacled Monarch [83946]		Species or species habitat may occur within area
Migratory Wetlands Species		
Actitis hypoleucos Common Sandpiper [59309]		Species or species habitat may occur within area
Calidris acuminata Sharp-tailed Sandpiper [874]		Species or species habitat likely to occur within area
Calidris ferruginea Curlew Sandpiper [856]	Critically Endangered	Species or species habitat may occur within area
Calidris melanotos Pectoral Sandpiper [858]		Species or species habitat may occur within area
Gallinago hardwickii Latham's Snipe, Japanese Snipe [863]		Species or species habitat may occur within area

Current Scientific Name Numenius madagascariensis	Threatened	Type of Presence
Eastern Curlew, Far Eastern Curlew [847]	Critically Endangered	Species or species habitat may occur within area
Tringa nebularia Common Greenshank, Greenshank [832]		Species or species habitat likely to occur within area

# Other Matters Protected by the EPBC Act

Listed Marine Species		[ Resource Information ]
Current Scientific Name	Threatened	Type of Presence
Bird		
Actitis hypoleucos Common Sandpiper [59309]		Species or species habitat may occur within area
Anseranas semipalmata Magpie Goose [978]		Species or species habitat may occur within area overfly marine area
Apus pacificus Fork-tailed Swift [678]		Species or species habitat likely to occur within area overfly marine area
Ardea ibis Cattle Egret [59542]		Species or species habitat may occur within area overfly marine area
Ardea modesta as Ardea alba Eastern Great Egret [82410]		Species or species habitat likely to occur within area overfly marine area

Current Scientific Name	Threatened	Type of Presence
Calidris acuminata Sharp-tailed Sandpiper [874]		Species or species habitat likely to occur within area
Calidris ferruginea Curlew Sandpiper [856]	Critically Endangered	Species or species habitat may occur within area overfly marine area
Calidris melanotos Pectoral Sandpiper [858]		Species or species habitat may occur within area overfly marine area
Gallinago hardwickii Latham's Snipe, Japanese Snipe [863]		Species or species habitat may occur within area overfly marine area
Haliaeetus leucogaster White-bellied Sea-Eagle [943]		Species or species habitat known to occur within area
Hirundapus caudacutus White-throated Needletail [682]	Vulnerable	Species or species habitat known to occur within area overfly marine area
Lathamus discolor Swift Parrot [744]	Critically Endangered	Species or species habitat likely to occur within area overfly marine area
Merops ornatus Rainbow Bee-eater [670]		Species or species habitat may occur within area overfly marine area
Monarcha melanopsis Black-faced Monarch [609]		Species or species habitat known to occur within area overfly marine area
Motacilla flava Yellow Wagtail [644]		Species or species habitat may occur within area overfly marine area

Current Scientific Name	Threatened	Type of Presence
Myiagra cyanoleuca Satin Flycatcher [612]		Species or species habitat known to occur within area overfly marine area
Numenius madagascariensis Eastern Curlew, Far Eastern Curlew [847]	Critically Endangered	Species or species habitat may occur within area
Rhipidura rufifrons Rufous Fantail [592]		Species or species habitat known to occur within area overfly marine area
Rostratula australis as Rostratula benghalensis (sensu Australian Painted Snipe [77037]	<u>l lato)</u> Endangered	Species or species habitat known to occur within area overfly marine area
Symposiachrus trivirgatus as Monarcha trivirgatus Spectacled Monarch [83946]		Species or species habitat may occur within area overfly marine area
Tringa nebularia Common Greenshank, Greenshank [832]		Species or species habitat likely to occur within area overfly marine area

### **Extra Information**

## Invasive Species [Resource Information]

Weeds reported here are the 20 species of national significance (WoNS), along with other introduced plants that are considered by the States and Territories to pose a particularly significant threat to biodiversity. The following feral animals are reported: Goat, Red Fox, Cat, Rabbit, Pig, Water Buffalo and Cane Toad. Maps from Landscape Health Project, National Land and Water Resouces Audit,

Name	Status	Type of Presence
Bird		
Acridotheres tristis		
Common Myna, Indian Myna [387]	Feral	Species or species habitat likely to occur within area

Name LEX-23228	Status	Type of Presence
Anas platyrhynchos Mallard [974]	Feral	Species or species habitat likely to occur within area
Carduelis carduelis European Goldfinch [403]	Feral	Species or species habitat likely to occur within area
Columba livia Rock Pigeon, Rock Dove, Domestic Pigeon [803]	Feral	Species or species habitat likely to occur within area
Lonchura punctulata Nutmeg Mannikin [399]	Feral	Species or species habitat likely to occur within area
Passer domesticus House Sparrow [405]	Feral	Species or species habitat likely to occur within area
Streptopelia chinensis Spotted Turtle-Dove [780]	Feral	Species or species habitat likely to occur within area
Sturnus vulgaris Common Starling [389]	Feral	Species or species habitat likely to occur within area
Frog		
Rhinella marina Cane Toad [83218]	Feral	Species or species habitat known to occur within area
Mammal		
Bos taurus  Domestic Cattle [16]	Feral	Species or species habitat likely to occur within area
Canis familiaris listed as Canis lupus familiaris Domestic Dog, Dingo [17]	Feral	Species or species habitat likely to occur within area
Felis catus Cat, House Cat, Domestic Cat [19]	Feral	Species or species habitat likely to occur within area

Name LEX-23228	Status	Type of Presence
Lepus capensis  Brown Hare [127]	Feral	Species or species habitat likely to occur within area
Mus musculus House Mouse [120]	Feral	Species or species habitat likely to occur within area
Oryctolagus cuniculus Rabbit, European Rabbit [128]	Feral	Species or species habitat likely to occur within area
Rattus norvegicus Brown Rat, Norway Rat [83]	Feral	Species or species habitat likely to occur within area
Rattus rattus Black Rat, Ship Rat [84]	Feral	Species or species habitat likely to occur within area
Sus scrofa Pig [6]	Feral	Species or species habitat likely to occur within area
Vulpes vulpes Red Fox, Fox [18]	Feral	Species or species habitat likely to occur within area
Plant		
Cabomba caroliniana Cabomba, Fanwort, Carolina Watershield, Fish Grass, Washington Grass, Watershield, Carolina Fanwort, Common Cabomba [5171]	WoNS	Species or species habitat likely to occur within area
Chrysanthemoides monilifera Bitou Bush, Boneseed [18983]	WoNS	Species or species habitat may occur within area
Eichhornia crassipes Water Hyacinth, Water Orchid, Nile Lily [13466]	WoNS	Species or species habitat likely to occur within area
Lantana camara Lantana, Common Lantana, Kamara Lantana, Large- leaf Lantana, Pink Flowered Lantana, Red Flowered Lantana, Red-Flowered Sage, White Sage, Wild Sage [10892]	WoNS	Species or species habitat likely to occur within area

Name LEX-23228	Status	Type of Presence
Opuntia spp. Prickly Pears [82753]	WoNS	Species or species habitat likely to occur within area
Parkinsonia aculeata Parkinsonia, Jerusalem Thorn, Jelly Bean Tree, Horse Bean [12301]	WoNS	Species or species habitat likely to occur within area
Parthenium hysterophorus Parthenium Weed, Bitter Weed, Carrot Grass, False Ragweed [19566]	WoNS	Species or species habitat likely to occur within area
Salix spp. except S.babylonica, S.x calodendron & S.x Willows except Weeping Willow, Pussy Willow and Sterile Pussy Willow [68497]	reichardtii WoNS	Species or species habitat likely to occur within area
Salvinia molesta Salvinia, Giant Salvinia, Aquarium Watermoss, Kariba Weed [13665]	WoNS	Species or species habitat likely to occur within area
Senecio madagascariensis Fireweed, Madagascar Ragwort, Madagascar Groundsel [2624]	WoNS	Species or species habitat likely to occur within area
Reptile		
Hemidactylus frenatus Asian House Gecko [1708]	Feral	Species or species habitat likely to occur within area
Indotyphlops braminus listed as Ramphotyphlops bram Flowerpot Blind Snake [88345]	<u>inus</u> Feral	Species or species habitat may occur within area

## EPBC Act Referrals [Resource Information]

Further details about the referral is available in the Environmental Impact Assessment System (EIAS); click on the title to access.

Referral			
Title	Reference	Referral Outcome	Assessment Status
168 Lot Residential and Commercial  Development at Deebing Heights	2009/4818	Not Controlled Action (Particular Manner)	Post-Approval
Casino Ipswich Pipeline	2007/3877	Controlled Action	Completed

Referral			
Title LEX-23228	Reference	Referral Outcome	Assessment Status 66
Construction & Operation 275/330kV  Transmission Line	2006/2820	Not Controlled Action (Particular Manner)	Post-Approval
Daleys Road Residential Development	2010/5638	Not Controlled Action	Completed
ECCO Ripley Residential Development, Ipswich, QLD	2015/7513	Controlled Action	Post-Approval
Grampian Drive residential development, Deebing Heights, Qld	2016/7634	Not Controlled Action	Completed
Improving rabbit biocontrol: releasing another strain of RHDV, sthrn two thirds of Australia	2015/7522	Not Controlled Action	Completed
Removal of Grey-headed Flying-fox Habitat	2005/2137	Not Controlled Action	Completed
Residential development, Rawlings Road, Ripley Valley	2016/7723	Controlled Action	Post-Approval
Residential Subdivision on Monterea Road, Ripley	2012/6644	Not Controlled Action	Completed
Residential/Commercial development Binnies Road, Ripley, Qld	2016/7669	Not Controlled Action	Completed
Ripley Road residential development, Ripley Valley, Qld	2017/8095	Controlled Action	Post-Approval
Ripley Town Centre, Ipswich, QLD	2015/7471	Not Controlled Action	Completed
Ripley View Residential Subdivision	2020/8615	Controlled Action	Further Information Request
South West Transport Corridor	2006/2547	Not Controlled Action	Completed



The information presented in this report has been provided by a range of data sources as acknowledged at the end of the report.

This report is designed to assist in identifying the locations of places which may be relevant in determining obligations under the Environment Protection and Biodiversity Conservation Act 1999. It holds mapped locations of World and National Heritage properties, Wetlands of International and National Importance, Commonwealth and State/Territory reserves, listed threatened, migratory and marine species and listed threatened ecological communities. Mapping of Commonwealth land is not complete at this stage. Maps have been collated from a range of sources at various resolutions.

Not all species listed under the EPBC Act have been mapped (see below) and therefore a report is a general guide only. Where available data supports mapping, the type of presence that can be determined from the data is indicated in general terms. People using this information in making a referral may need to consider the qualifications below and may need to seek and consider other information sources.

For threatened ecological communities where the distribution is well known, maps are derived from recovery plans, State vegetation maps, remote sensing imagery and other sources. Where threatened ecological community distributions are less well known, existing vegetation maps and point location data are used to produce indicative distribution maps.

For species where the distributions are well known, maps are digitised from sources such as recovery plans and detailed habitat studies. Where appropriate, core breeding, foraging and roosting areas are indicated under 'type of presence'. For species whose distributions are less well known, point locations are collated from government wildlife authorities, museums, and non-government organisations; bioclimatic distribution models are generated and these validated by experts. In some cases, the distribution maps are based solely on expert knowledge.

Threatened, migratory and marine species distributions have been derived through a variety of methods. Where distributions are well known and if time permits, maps are derived using either thematic spatial data (i.e. vegetation, soils, geology, elevation, aspect, terrain, etc) together with point locations and described habitat; or environmental modelling (MAXENT or BIOCLIM habitat modelling) using point locations and environmental data layers.

Where very little information is available for species or large number of maps are required in a short time-frame, maps are derived either from 0.04 or 0.02 decimal degree cells; by an automated process using polygon capture techniques (static two kilometre grid cells, alpha-hull and convex hull); or captured manually or by using topographic features (national park boundaries, islands, etc). In the early stages of the distribution mapping process (1999-early 2000s) distributions were defined by degree blocks, 100K or 250K map sheets to rapidly create distribution maps. More reliable distribution mapping methods are used to update these distributions as time permits.

Only selected species covered by the following provisions of the EPBC Act have been mapped:

- migratory and
- marine

The following species and ecological communities have not been mapped and do not appear in reports produced from this database:

- threatened species listed as extinct or considered as vagrants
- some species and ecological communities that have only recently been listed
- some terrestrial species that overfly the Commonwealth marine area
- migratory species that are very widespread, vagrant, or only occur in small numbers

The following groups have been mapped, but may not cover the complete distribution of the species:

- non-threatened seabirds which have only been mapped for recorded breeding sites
- seals which have only been mapped for breeding sites near the Australian continent

Such breeding sites may be important for the protection of the Commonwealth Marine environment.

68

# Acknowledgements

This database has been compiled from a range of data sources. The department acknowledges the following custodians who have contributed valuable data and advice:

- -Office of Environment, Energy and Science, New South Wales
- -Department of Environment, Land, Water and Planning, Victoria
- -Department of Primary Industries, Parks, Water and Environment, Tasmania
- -Government of South Australia, Department for Environment and Water, South Australia
- -Department of Environment and Natural Resources, Northern Territory
- -Department of Environment and Science, Queensland
- -Department of Biodiversity, Conservation and Attractions, Western Australia
- -Environment, Planning and Sustainable Development Directorate, ACT
- -Birdlife Australia
- -Department of Environment and Energy, Australian Bird and Bat Banding Scheme
- -CSIRO, Australian National Wildlife Collection
- -Natural history museums of Australia
- -Australian Museum
- -Museums Victoria
- -South Australian Museum
- -Queensland Museum
- -Online Zoological Collections of Australian Museums
- -Queensland Herbarium
- -National Herbarium of NSW
- -National Herbarium of Victoria
- -Tasmanian Herbarium
- -State Herbarium of South Australia
- -Northern Territory Herbarium
- -Western Australian Herbarium
- -Australian National Herbarium, Canberra
- -University of New England
- -Ocean Biogeographic Information System
- -Australian Government, Department of Defence
- -Forestry Corporation of NSW
- -Geoscience Australia
- -CSIRO
- -Australian Tropical Herbarium, Cairns
- -eBird Australia
- -Australian Government Australian Antarctic Data Centre
- -Museum and Art Gallery of the Northern Territory
- -Australian Government National Environmental Science Program
- -Australian Institute of Marine Science
- -Reef Life Survey Australia
- -American Museum of Natural History
- -Queen Victoria Museum and Art Gallery, Inveresk, Tasmania
- -Tasmanian Museum and Art Gallery, Hobart, Tasmania
- -Other groups and individuals

The Department is extremely grateful to the many organisations and individuals who provided expert advice and information on numerous draft distributions.

LEX-23228 69

s. 22(1)(a)(ii) Document 1A(6)

**From:** Species Policy

Sent: Wednesday, 23 September 2020 4:04 PM

**To:** s. 22(1)(a)(ii)

Cc: s. 22(1)(a)(ii) ; s. 22(1)(a)(ii); Species Policy; Environment Protection

Subject: Residential Development, 357 Ripley Road, Ripley, Qld (EPBC 2019/8539) Request

for stat doc check [SEC=OFFICIAL]

Hi s. 22(1)(a)(ii)

On behalf of the Protected Species and Communities Branch, I confirm that we are not anticipating any changes to the documents relating to the threatened species and ecological communities identified by EAD in the email below in the coming six weeks.

Please note that PSCB has not re-checked whether the correct documents are present or that the citation information is correct.

Regards, s. 22(1)(a)(ii

#### s. 22(1)(a)(ii)

Assistant Director | Species Information and Policy Section | s. 22(1)(a)(ii)
Department of Agriculture, Water and the Environment | s. 47F(1)
PO Box 858 | CANBERRA ACT 2601
s. 22(1)(a)(ii)@awe.gov.au | awe.gov.au

From: s. 22(1)(a)(ii) <s. 22(1)(a)(ii)@environment.gov.au>

Sent: Wednesday, 23 September 2020 10:03 AM

To: Species Policy <SpeciesPolicy@environment.gov.au>

Cc: s. 22(1)(a)(ii) <s. 22(1)(a)(ii) @environment.gov.au>; s. 22(1)(a)(ii)

s. 22(1)(a)(ii) @environment.gov.au>

**Subject:** RE: Residential Development, 357 Ripley Road, Ripley, Qld (EPBC 2019/8539) Request for advice on new listings, advices and plans [SEC=OFFICIAL]

Hi Species Information and Policy Section,

The proposed decision for Residential Development, 357 Ripley Road, Ripley, Qld (EPBC 2019/8539) is likely to be signed by the delegate soon.

I would be grateful if you could please advise on whether or not there are any new, revised or imminent conservation advices, recovery plans or threat abatement plans that may be relevant to this project.

I have reviewed the statutory documents report below, and can confirm the relevant statutory documents have been correctly identified for the listed threatened species and ecological communities.

The last check of SPRAT for new or revised conservation advices, recovery plans or threat abatement plans was done 23 September 2020.

Thanks

s. 22(1)(a)(ii)

LEX-23228 70

From: s. 22(1)(a)(ii) <s. 22(1)(a)(ii) @environment.gov.au>

Sent: Tuesday, 22 September 2020 4:02 PM

**To:** s. 22(1)(a)(ii) <s. 22(1)(a)(ii) <u>@environment.gov.au</u>>

Cc: s. 22(1)(a)(ii) <s. 22(1)(a)(ii) @environment.gov.au>

Subject: Residential Development, 357 Ripley Road, Ripley, Qld (EPBC 2019/8539) Request for advice on new

listings, advices and plans [SEC=OFFICIAL]

The proposed decision for Residential Development, 357 Ripley Road, Ripley, Qld (EPBC 2019/8539) is likely to be signed by the delegate soon.

The project is located at Ripley, Queensland. Could you please provide advice as to whether or not there are any new, revised or imminent conservation advices, recovery plans or threat abatement plans that may be relevant to this project?

I've included below a list of the species and ecological communities which are likely to be significantly impacted by the project and the CAs, RPs and TAPs that have been considered in the decision.

The last check of SPRAT for new or revised conservation advices, recovery plans or threat abatement plans was done today (22 September 2020).

Let me know if you need anything else and if possible can you please let me know by the end of the week (25 September 2020)? I apologise for the short notice.

Thanks,

s. 47C(1)

LEX-23228 71

#### s. 22(1)(a)(ii)

**Environment Assessment Officer** 

Queensland South and Sea Dumping | Assessments Queensland and Sea Dumping Branch **Department of Agriculture, Water and the Environment** 

T: s. 22(1)(a)(ii) | + GPO Box 787, Canberra ACT 2601


E: s. 22(1)(a)(ii)@awe.gov.au

Please consider the Environment before printing this email











#### Notification of

# EXTENSION TO TIME IN WHICH TO MAKE A DECISION WHETHER TO APPROVE A CONTROLLED ACTION

# Residential Development, 357 Ripley Road, Ripley, Qld (EPBC 2019/8539)

This specification is made under section 130(1A) of the *Environment Protection and Biodiversity Conservation Act 1999* (EPBC Act).

# **Proposed action**

The development of a residential subdivision and associated		
ructure at 357 Ripley Road, Ripley, Queensland [See EPBC		
erral 2019/8539]		
r		

designated person who proposes to take the action HB Doncaster Pty Ltd ABN 15 164 200 533

# Specified longer period

# specified longer period

The relevant period in which the Minister must make a decision on whether or not to approve the controlled action is extended by a period of **5 business days** from 26 October 2020 to 2 November 2020.

This specification is provided for the purposes of sections 130(1A), 130(1B) and 130(4) of the Environment Protection and Biodiversity Conservation Act 1999.

# Person authorised to make decision

Name and position Richard Miles

**Acting Assistant Secretary** 

Environment Assessments Queensland and Sea Dumping Branch

#### signature

# date of decision




























# s. 22(1)(a)(ii) Document 1D

From: ROWLAND Philip < s. 47F(1) @des.qld.gov.au>

Sent: Thursday, 22 October 2020 6:43 PM

To: s. 22(1)(a)(ii) Cc: s. 47F(1)

**Subject:** EPBC Ref:2019/8539 Residential Development, 357 Ripley Road, Ripley QLD

**Attachments:** KACT Comments.pdf; DES Response 8539.pdf

# s. 22(1)(a)(ii)

Please find attached a covering letter and comments on the proposed decision for the referral action.

# Regards



**Philip Rowland** 

Manager

**Environmental Impact Assessment | Operational Support Environmental Services and Regulation** 

Department of Environment and Science

s. 47F(1)

s. 47F(1)

400 George St Brisbane 4001 GPO Box 2454 Brisbane, Queensland Australia

The information in this email together with any attachments is intended only for the person or entity to which it is addressed and may contain confidential and/or privileged material. There is no waiver of any confidentiality/privilege by your inadvertent receipt of this material.

Any form of review, disclosure, modification, distribution and/or publication of this email message is prohibited, unless as a necessary part of Departmental business.

If you have received this message in error, you are asked to inform the sender as quickly as possible and delete this message and any copies of this message from your computer and/or your computer system network.

-----



Department of **Environment and Science** 

Ref 101/0003868

22 October 2020

s. 22(1)(a)(ii)

Project Manager
Environment Assessments Queensland and Sea Dumping Branch
Department of Agriculture, Water and the Environment
GPO Box 858
CANBERRA ACT 2601

Dear s. 22(1)(a)(ii)

Invitation to comment on proposed approval decision – Residential Development, 357 Ripley Road, Ripley, Qld (EPBC 2019/8539)

Thank you for your department's letter dated 8 October 2020, advising the Department of Environment and Science (DES) on the above proposed approval decision under the *Environment Protection and Biodiversity Conservation Act 1999.* 

Please find attached detailed comments from the DES Koala Assessment & Compliance Team on the proposed decision.

Should you have any further enquiries, please contact me on telephone s. 47F(1)

Yours sincerely

s. 47F(1)

Philip Rowland

Manager, Environmental Impact Assessment

Level 9 400 George Street Brisbane GPO Box 2454 Brisbane Queensland 4001 Australia Telephone s. 47F(1) Facsimile + 61 7 3330 5875

Website www.des.qld.gov.au
ABN 46 640 294 485























#### **APPROVAL**

## Residential Development, 357 Ripley Road, Ripley, Qld (EPBC 2019/8539)

This decision is made under sections 130(1) and 133(1) of the *Environment Protection and Biodiversity Conservation Act 1999 (Cth)*. Note that section 134(1A) of the **EPBC Act** applies to this approval, which provides in general terms that if the approval holder authorises another person to undertake any part of the action, the approval holder must take all reasonable steps to ensure that the other person is informed of any conditions attached to this approval, and that the other person complies with any such condition.

#### **Details**

Person to whom the approval is granted (approval holder)

ACN or ABN of approval holder

Action Action The development of a residential subdivision and associated infrastructure at 357 Ripley Road, Ripley, Queensland [See EPBC Act referral 2019/8539]

# **Proposed Approval decision**

My decision on whether or not to approve the taking of the action for the purposes of the controlling provision for the action is as follows.

#### **Controlling Provisions**

Listed Threatened Species and Communities	
Section 18	Approve
Section 18A	Approve

# Period for which the approval has effect

This approval has effect until 31 December 2045.

#### **Decision-maker**

Name and position	Kim Farrant
	Assistant Secretary of Environment Assessments Queensland and Sea
	Dumping Branch
	Department of Agriculture, Water and the Environment
Signature	

# Date of decision

#### **Conditions of approval**

This approval is subject to the conditions under the EPBC Act as set out in ANNEXURE A.

#### ANNEXURE A – CONDITIONS OF APPROVAL

# Part A – Conditions specific to the action

- 1. To minimise impacts to the Koala and Grey-headed Flying-fox, the approval holder must:
  - a. not clear more than 56.20 ha of Koala habitat and Grey-headed Flying-fox habitat within the development area; and,
  - b. not clear outside the development area.
- 2. To minimise the risk of injury or death to **Koalas** and **Grey-headed Flying-foxes** within the **development area** during **clearing** and **construction**, the approval holder must:
  - ensure that a qualified fauna spotter catcher is present during all clearing and empowered to
    guide all clearance to ensure that Koalas and Grey-headed Flying-foxes have safely moved out
    of the development area of their own volition before Koala habitat and Grey-headed Flyingfox habitat is cleared; and,
  - b. install temporary Koala exclusion fencing around construction works. Temporary Koala exclusion fencing must be installed immediately after clearing and prior to the commencement of construction. Temporary Koala exclusion fencing must remain in place around any construction area until all construction activities within that fenced area are completed.
- 3. For the ongoing protection of the local **Koala** population at the proposed impact site, the approval holder must:
  - a. install and maintain, for the duration of the approval, **Koala awareness signage** in no less than four locations along the edge of the esplanade road that faces the **on-site open space area** at indicative locations shown by the red dots on <u>Attachment B</u>; and,
  - install traffic calming measures and install prominent signage to limit vehicle speeds to minimise the risk of injury or deaths of **Koalas** occurring on residential roads in the development area.
- 4. To compensate for the **clearing** and **functional loss** of 56.20 ha of **Koala habitat** and **Grey-headed Flying-fox habitat**, the approval holder must:
  - a. **Legally secure** at least 66 ha of land at the **Cherry Gully East Offset Area** and commence **management activities** prior to the **commencement of the action**;
  - within 20 business days of legally securing the Cherry Gully East Offset Area, provide the
     Department with written evidence demonstrating that the Cherry Gully East Offset Area has
     been legally secured (e.g. legal security documentation), and shapefiles of the offset
     attributes; and,
  - c. complete all management activities as described in the Cherry Gully East Offset Area Management Plan by 31 January 2045.

Note: Uses or activities at the offset site are not permitted if they are not compatible with the primary purpose of conservation.

5. During **Year 1**, the approval holder must complete baseline surveys of the entire **Cherry Gully East Offset Area** to determine the:

- a. vegetation condition attributes for each Regional Ecosystem;
- b. extent of weed cover; and,
- c. seasonal feral animal abundance.

The baseline surveys must be undertaken by a **suitably qualified field ecologist** in accordance with a scientifically valid, robust, and repeatable methodology.

- 6. Within three months of completion of the baseline surveys required under Condition 5, the approval holder must engage a **suitably qualified field ecologist** to update the **Cherry Gully East Offset Area Management Plan** to include the following:
  - a. include the results of the baseline surveys required under Condition 5;
  - b. provide details of how the outcomes specified in Conditions 9 12 will be achieved; and,
  - c. specify a program of monitoring, and reporting progress against, performance and completion criteria in respect of achieving the ecological outcomes specified in Conditions 9 12.
- 7. The updated **Cherry Gully East Offset Area Management Plan** referred to in Condition 6 must be published on the **website** and remain published for the duration of the approval. The approval holder must implement the published updated **Cherry Gully East Offset Area Management Plan** for the duration of the approval, and must achieve the outcomes required under Conditions 9 12.
- 8. In accordance with the Offset Area Management Plan, the approval holder must publish each Cherry Gully East Offset Area Management Plan Annual Report on the website within 40 business days following the end of the 12 month reporting period. The approval holder must keep each Cherry Gully East Offset Area Management Plan Annual Report published from the date it is first published for the duration of the approval.

# Pest and Weed management

- 9. The approval holder must:
  - a. demonstrate, by the end of Year 5, that the abundance of feral animals at the Cherry Gully
     East Offset Area is reduced by 95% relative to the abundance of feral animals determined by
     the baseline surveys,
  - b. for the rest of the period of effect of the approval, ensure that the abundance of **feral animals** is less than 5% of the abundance of **feral animals** determined by the baseline surveys; and,
  - ensure that zero Koala injuries or mortalities occur as a result of the presence of feral animals.
- 10. The approval holder must demonstrate that the **extent of weed cover** at the **Cherry Gully East**Offset Area is:
  - a. by the end of **Year 5**, reduced by 80% relative to the **extent of weed cover** determined by the baseline surveys;
  - b. by the end of **Year 10**, reduced by 95% relative to the **extent of weed cover** determined by the baseline surveys; and,
  - c. for the remainder of the approval, no more than 5% of the **extent of weed cover** determined by the baseline surveys.

#### Stock Exclusion

11. For the protection of **Koala Habitat** and **Grey-headed Flying-fox habitat**, the approval holder must demonstrate by the end of **Year 1** that **fauna friendly stock exclusion fencing** has been installed around the entire perimeter of the **Cherry Gully East Offset Area**. The approval holder must ensure that the **fauna friendly stock exclusion fencing** is maintained and effective for its purpose for the duration of the approval, and ensure that zero stock incursions occur.

### **Habitat Quality Improvement**

- 12. For the protection of the **Koala** and **Grey-headed Flying-fox** the approval holder must achieve the following outcomes at the **Cherry Gully East Offset Area** by 31 January 2045:
  - Undertake ecological work to restore vegetation condition attributes to the benchmark for each Regional Ecosystem at the Cherry Gully East Offset Area specified in the Cherry Gully East Offset Area Management Plan; and,
  - b. Achieve the **rehabilitation success criteria** by **Year 10** as a result of planting, and maintaining trees of appropriate species, and once the **rehabilitation success criteria** are achieved, maintain for the duration of the approval.

The approval holder is responsible to achieve and maintain the outcomes specified under Condition 12 for the period of effect of the approval.

- 13. If, at any time during the period of effect of the approval, the **Minister** is not satisfied that any of the requirements or outcomes under Conditions 9 12 have been or are likely to be achieved or maintained, the **Minister** may request (in writing) further evidence from the approval holder as to how the requirements or outcomes of these Conditions will be achieved or maintained. If requested by the **Minister**, the approval holder must:
  - a. provide a report to the **Department** that documents the cause of the potential or actual non-achievement of required outcomes, the corrective actions to be taken (including timeframes for reporting to the **Department** the success of those actions) and the contingency measures that will be implemented to prevent further occurrences;
  - revise the updated Cherry Gully East Offset Area Management Plan, applying the advice of a
    suitably qualified field ecologist and within a timeframe determined by the Minister, to
    include the corrective actions and contingency measures and a program of when and how the
    relevant contingency measures and corrective actions will be implemented;
  - c. submit the revised **Cherry Gully East Offset Area Management Plan** to the **Department** for the **Minister**'s approval, within a timeframe determined by the **Minister**; and,
  - d. implement the approved revised **Cherry Gully East Offset Area Management Plan** as required by Condition 13.c.

#### Part B – Standard administrative conditions

#### Notification of date of commencement of the action

- 14. The approval holder must notify the **Department** in writing of the date of **commencement of the action** within ten **business days** after the date of **commencement of the action**.
- 15. If the **commencement of the action** does not occur within five years from the date of this approval, then the approval holder must not **commence the action** without the prior written agreement of the **Minister**.

# **Compliance records**

- 16. The approval holder must maintain accurate and complete compliance records.
- 17. If the **Department** makes a request in writing, the approval holder must provide electronic copies of **compliance records** to the **Department** within the timeframe specified in the request.

**Note:** Compliance records may be subject to audit by the **Department** or an independent auditor in accordance with section 458 of the **EPBC Act**, and or used to verify compliance with the conditions. Summaries of the result of an audit may be published on the **Department**'s website or through the general media.

#### **Annual compliance reporting**

- 18. The approval holder must prepare a **compliance report** for each 12 month period following the date of **commencement of the action**, or otherwise in accordance with an annual date that has been agreed to in writing by the **Minister**. The approval holder must:
  - a. publish each **compliance report** on the **website** within 60 **business days** following the relevant 12 month period;
  - notify the **Department** by email that a **compliance report** has been published on the **website**and provide the weblink for the **compliance report** within five **business days** of the date of
    publication;
  - c. keep all compliance reports publicly available on the website until this approval expires;
  - d. exclude or redact **sensitive ecological data** from **compliance reports** published on the **website**; and,
  - e. where any **sensitive ecological data** has been excluded from the version published, submit the full **compliance report** to the **Department** within five **business days** of publication.

Note: Compliance reports may be published on the Department's website.

#### Reporting non-compliance

- 19. The approval holder must notify the **Department** in writing of any: **incident**; non-compliance with the conditions; or non-compliance with the commitments made in **plans**. The notification must be given as soon as practicable, and no later than two **business days** after becoming aware of the **incident** or non-compliance. The notification must specify:
  - a. any condition which is or may be in breach;
  - b. a short description of the **incident** and/or non-compliance; and,
  - the location (including co-ordinates), date, and time of the incident and/or non-compliance.
     In the event the exact information cannot be provided, provide the best information available.
- 20. The approval holder must provide to the **Department** the details of any **incident** or non-compliance with the conditions or commitments made in **plans** as soon as practicable and no later than ten **business days** after becoming aware of the **incident** or non-compliance, specifying:
  - a. any corrective action or investigation which the approval holder has already taken or intends to take in the immediate future;
  - b. the potential impacts of the incident or non-compliance; and,
  - c. the method and timing of any remedial action that will be undertaken by the approval holder.

#### Independent audit

21. The approval holder must ensure that **independent audits** of compliance with the conditions are conducted as requested in writing by the **Minister**.

- 22. For each independent audit, the approval holder must:
  - a. provide the name and qualifications of the independent auditor and the draft audit criteria to the **Department**;
  - b. only commence the **independent audit** once the audit criteria have been approved in writing by the **Department**; and,
  - c. submit an audit report to the **Department** within the timeframe specified in the approved audit criteria.
- 23. The approval holder must publish the audit report on the **website** within ten **business days** of receiving the **Department's** approval of the audit report and keep the audit report published on the **website** until the end date of this approval.

# Completion of the action

24. Within 30 days after the **completion of the action**, the approval holder must notify the **Department** in writing and provide **completion data**.

#### Part C - Definitions

In these conditions, except where contrary intention is expressed, the following definitions are used:

**Benchmark** means the quantitative value for the relevant BioCondition attribute specified for each **Regional Ecosystem** by the Queensland Herbarium, as described in *the BioCondition Benchmarks of Southeast Queensland (10/1/2019)* or a subsequent version approved by the Queensland Government.

**Business day(s)** means a day that is not a Saturday, a Sunday or a public holiday in the state or territory of the action.

Cherry Gully East Offset Area means the area located within the red dotted line on Attachment C. The Cherry Gully East Offset Area is located at Lot 1 on CSH1549, on Littles Road, Toogoolawah, Queensland.

Cherry Gully East Offset Area Management Plan means the *Cherry Gully East Offset Area*Management Plan 2020, prepared by One Environment and dated 26 June 2020 or the revised version approved by the Minister.

Cherry Gully East Offset Area Management Plan Annual Report means each annual report compiled by the Offset provider (to report on all management activities, surveys, results and outcomes within the previous 12-month operational period), as required in the Cherry Gully East Offset Area Management Plan.

**Clear/clearing/clearance/cleared** means the cutting down, felling, thinning, logging, removing, killing, destroying, poisoning, ringbarking, uprooting or burning of vegetation (but not including weeds – see the *Australian weeds strategy 2017 to 2027* for further guidance).

**Commencement of the action** means the first instance of any specified activity associated with the action including **clearing** and **construction**. **Commencement of the action** does not include minor physical disturbance necessary to:

- a. undertake pre-clearance surveys or monitoring programs;
- b. install signage and /or temporary fencing;
- c. protect environmental and property assets from fire, weeds and pests, including erection of temporary fencing, and use of existing surface access tracks; and
- d. install temporary site facilities for persons undertaking pre-commencement activities so long as these are located where they have no impact on the **protected matters**.

**Completion data** means an environmental report and spatial data clearly detailing how the conditions of this approval have been met. The **Department**'s preferred spatial data format is **shapefile**. This includes but is not limited to information detailing:

- a. the date, location and extent of **protected matter** habitat **cleared** within the **development** area;
- b. the location, extent and quality of **protected matter** habitat within the **Cherry Gully Station East Offset Area**;
- c. weed extent within the Cherry Gully Station East Offset area;
- d. feral animal numbers within the Cherry Gully Station East Offset area; and,
- e. **Koala density** and **Grey-Headed Flying-fox** presence at the **Cherry Gully Station East Offset area.**

**Completion of the action** means the time at which all approval conditions (except Condition 24) have been fully met.

**Compliance records** means all documentation or other material in whatever form required to demonstrate compliance with the conditions of approval in the approval holder's possession or that are within the approval holder's power to obtain lawfully.

### Compliance reports means written reports:

- i. providing accurate and complete details of compliance, incidents, and non-compliance with the conditions and the plans;
- ii. consistent with the **Department's** Annual Compliance Report Guidelines (2014);
- iii. include a **shapefile** of any **clearance** of any **protected matters**, or their habitat, undertaken within the relevant 12 month period; and,
- iv. annexing a schedule of all **plans** prepared and in existence in relation to the conditions during the relevant 12 month period.

**Construction** means the erection of a building or structure that is or is to be fixed to the ground and wholly or partially fabricated on-site; the alteration, maintenance, repair or demolition of any building or structure; preliminary site preparation work which involves breaking of the ground (including pile driving); the laying of pipes and other prefabricated materials in the ground, and any associated excavation work; but excluding minor physical disturbance as specified in the definition of **Commencement of the action**.

**Department** means the Australian Government agency responsible for administering the **EPBC Act**.

**Development area** means the 56.20 ha area enclosed by the black line designated as 'Referral Area' on <u>Attachment A</u> comprising Lot 2 on RP196154, Lot 1 on RP196152, Lot 1 on RP196150, Lot 342 on S3173 at 357 Ripley Road, Ripley Queensland.

**EPBC Act** means the *Environment Protection and Biodiversity Conservation Act 1999* (Cth).

**Extent of weed cover** means the proportion (expressed as a percentage) of the total land area in which any square metre contains a non-native plant species known to restrict the movement of **Koala** and/or degrade the quality of **Koala habitat** and/or habitat for **Grey-headed Flying-fox**, or its ability to regenerate.

**Fauna spotter catcher** means a person licenced under the Queensland *Nature Conservation Act 1992* to detect, capture, care for, assess, and release wildlife disturbed by vegetation **clearance** activities who has at least three years' experience undertaking this work with **Koala**.

**Fauna friendly stock exclusion fencing** means fencing designed to prevent access by grazing animals to offset areas while providing for the free movement of **Koalas** and **Grey-headed Flying-foxes**.

Feral animals means non-native feral animals known to predate on the Koala.

**Functional loss** means the isolation of a small area of habitat due to the clearance of surrounding connective vegetation, which results in the loss of ecological function for a protected matter.

**Grey-headed Flying-fox(es)** means the Grey-Headed Flying-fox (*Pteropus poliocephalus*) listed as a threatened species under the **EPBC Act**.

**Grey-Headed Flying-fox habitat** means areas of vegetation that contain **Grey-headed Flying-fox** foraging trees, including winter and spring flowering species.

**Incident** means any event which has the potential to, or does, impact on one or more **protected** matter(s).

**Independent audit** means an audit conducted by an independent and **suitably qualified person** as detailed in the *Environment Protection and Biodiversity Conservation Act 1999 Independent Audit and Audit Report Guidelines* (2019).

**Koala(s)** means the Koala (*Phascolarctos cinereus*) (combined populations of Qld, NSW and the ACT) listed as a threatened species under the **EPBC Act**.

**Koala awareness signage** means prominent, legible, clearly understood signage for the purposes of alerting drivers that **Koalas** may be in the vicinity.

**Koala density** means the number and/or utilisation and distribution of **Koalas** per hectare as determined in field surveys over the entire **Cherry Gully East Offset Area** undertaken by a **suitably qualified field ecologist** using a scientifically robust and repeatable methodology over a timeframe that serves as a sound basis for comparison.

**Koala exclusion fencing** means fencing which prevents the movement of **Koalas**. Suitable examples of **Koala exclusion fencing** design are provided in *Koala Sensitive Design Guideline: A guide to koala sensitive designed measures for planning and development activities, version 2.0 (Queensland Department of Environment and Science, 2020).* 

**Koala food trees** means a species of tree of genus *Angophora, Corymbia, Eucalyptus, Lophostemon* or *Melaleuca*, with a height of more than 4 metres or with a trunk circumference more than

31.5 centimetres at 1.3 metres above the ground, the leaves of which are known to be consumed by the **Koala**.

**Koala habitat** means any forest or woodland containing species that are known **Koala food trees**, or shrubland with emergent food trees (as defined in the **Koala referral guidelines**).

**Koala referral guidelines** means the **Department's** *EPBC Act referral guidelines for the vulnerable Koala (combined populations of Queensland, New South Wales and the Australian Capital Territory),* Commonwealth of Australia, 2014.

**Legally secure(d/ing)** means to provide ongoing conservation protection on the title of the land, under an enduring protection mechanism, such as a voluntary declaration under the *Vegetation Management Act 1999* (Qld) or another enduring protection mechanism agreed to in writing by the **Department**.

**Legal security documentation** means any documentation associated with **legally securing** offset site(s), including (but not limited to) management plans. **Legal security documentation** must include (at a minimum) the following:

- a) Details of the **management activities** to be undertaken to achieve the outcomes prescribed under conditions 4 12; and,
- b) A commitment that **legal security** of the **Cherry Gully East Offset Area** and **management** activities to achieve and maintain the outcomes prescribed under conditions 4 12 will be in place for the duration of the impact.

Management activities means activities to be undertaken at the Cherry Gully East Offset Area, including (but not limited to):

- a. detailed baseline surveys to determine **extent of weed cover** and seasonal **feral animal** abundance;
- b. management of weeds and feral animals;
- c. installation of fauna friendly stock exclusion fencing;
- d. ecological work to restore the Regional Ecosystems at the Cherry Gully East Offset Area
- e. activities associated with planting new **Koala habitat** and **Grey-headed Flying-fox foraging habitat**; and,
- f. activities associated with seed collection and propagation of planting stock.

**Minister** means the Australian Government Minister administering the **EPBC Act** including any delegate thereof.

Offset attributes means an '.xls' file capturing relevant attributes of the offset area, including:

- a. EPBC Act reference number;
- b. physical address of the Cherry Gully East Offset Area;
- c. coordinates of the boundary points in decimal degrees;
- d. **protected matters** that the offset compensates for;
- e. any additional **EPBC Act** listed threatened species and communities that are benefiting from the offset; and,
- f. size of the **Cherry Gully East Offset Area** in hectares.

**On-site open space area** means the shaded light-green area located in the south-west corner of the **development area**, north of Monterea Road, as shown on <u>Attachment B</u>.

**Plan(s)** means any of the documents required to be prepared, approved by the **Minister**, and/or implemented by the approval holder and published on the **website** in accordance with these conditions (includes action management plans and/or strategies).

**Protected matter(s)** means a matter protected under a controlling provision in Part 3 of the **EPBC Act** for which this approval has effect.

**Regional Ecosystem** means a vegetation community in a bioregion that is consistently associated with a particular combination of geology, landform and soil as classified by the Queensland Government under the *Vegetation Management Act, 1999*.

**Rehabilitation success criteria** means to have successfully established a minimum of 150 **Koala food trees** per hectare, including a minimum of 100 **Grey-Headed Flying-fox foraging habitat** trees per hectare.

**Sensitive ecological data** means data as defined in the Australian Government Department of the Environment (2016) *Sensitive Ecological Data – Access and Management Policy V1.0*.

**Shapefile(s)** means location and attribute information of the action provided in an Esri shapefile format. **Shapefiles** must contain '.shp', '.shx', '.dbf' files and a '.prj' file that specifies the projection/geographic coordinate system used. **Shapefiles** must also include an '.xml' metadata file that describes the shapefile for discovery and identification purposes.

**Suitably qualified field ecologist** means a person who has professional qualifications and at least three years' work experience designing and implementing flora and fauna surveys and management plans for the **Koala** and/or the **Grey-headed Flying-fox** using relevant protocols, standards, methods and/or literature.

**Vegetation condition attributes** means attributes that indicate vegetation functions for biodiversity, as defined in the most recent officially released version of *Queensland's BioCondition Assessment Manual*.

**Website** means a set of related web pages located under a single domain name attributed to the approval holder and available to the public.

**Year 1** means the period within 12 months from the date of this approval.

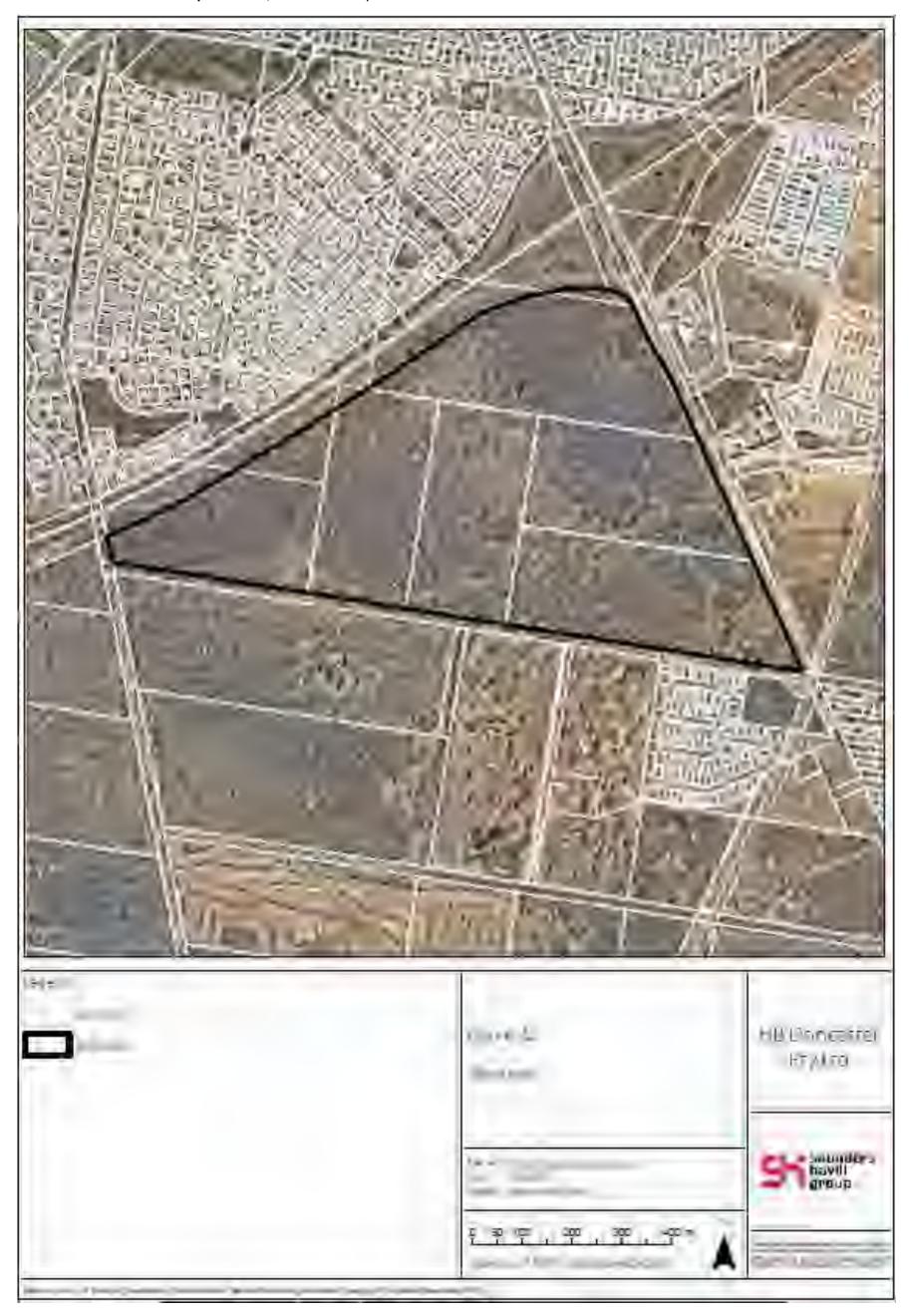
Year 2 means the period within two years from the date of this approval.

**Year 5** means the period within five years from the date of this approval.

**Year 10** means the period within ten years from the date of this approval.

## **ATTACHMENTS**

**Attachment A:** Site aerial of **development area**, as delineated by the black line.



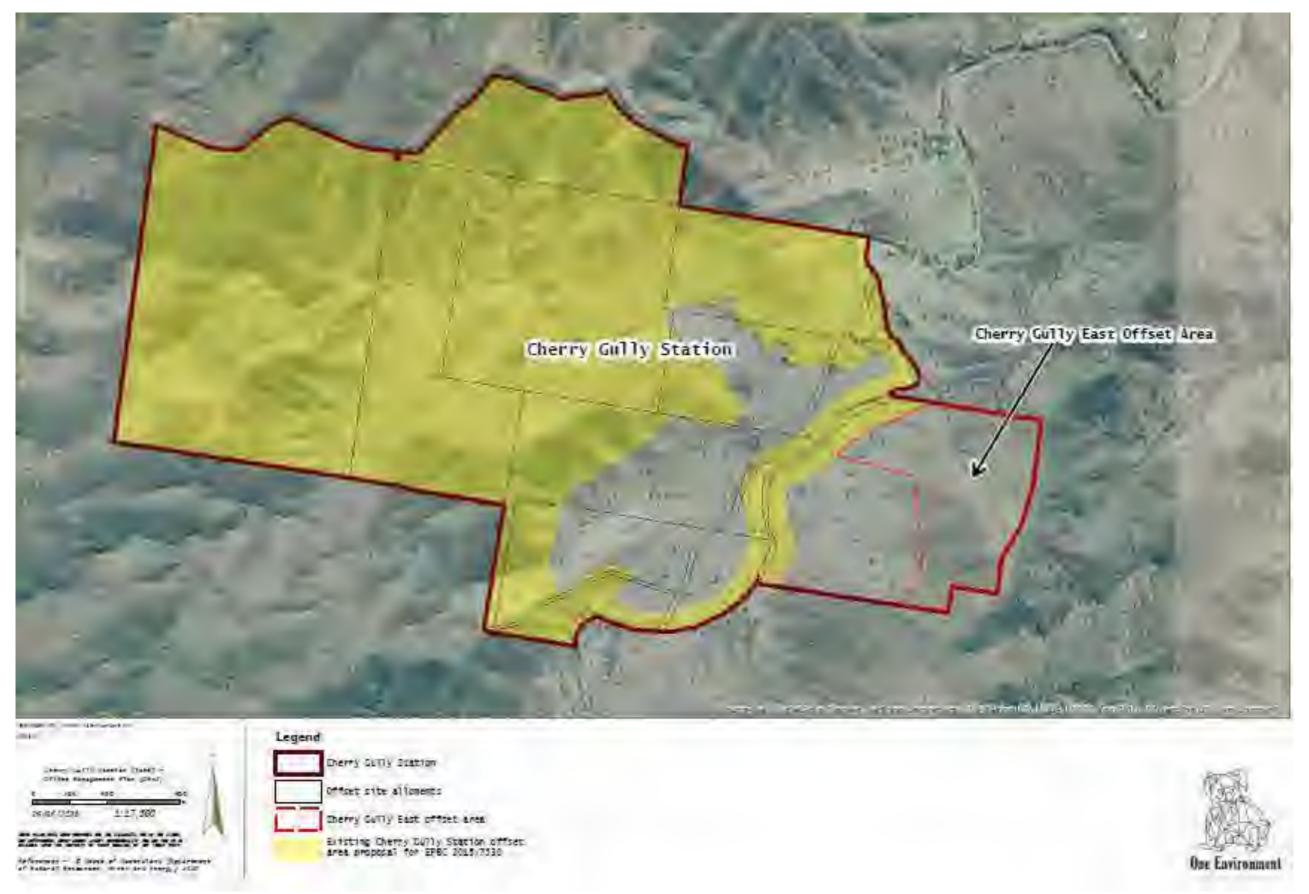
LEX-23228

Attachment B: Map of development area, with indicative locations of Koala awareness signage.



LEX-23228

## Attachment C: Map of the Cherry Gully East Offset Area.





EPBC Ref: 2019/8539

s. 47F(1)

Group Director
HB Doncaster Pty Ltd
727 Collins Street
DOCKLANDS VIC 3008

Dear s. 47F(1)

# Decision on approval Residential Development, 357 Ripley Road, Ripley, Queensland

I am writing to you in relation to your proposal to develop a residential subdivision and associated infrastructure at 357 Ripley Road, Ripley, Queensland.

I have considered the proposal in accordance with Part 9 of the *Environment Protection and Biodiversity Conservation Act 1999* (EPBC Act) and have decided to grant an approval HB Doncaster Pty Ltd. The details of my decision are attached. The proposal must be undertaken in accordance with the conditions specified in the approval.

I would appreciate your assistance by informing me when you start the action and who will be the contact person responsible for the administration of the approval decision.

Please note, any plans required as conditions of approval will be regarded as public documents unless you provide sufficient justification to warrant commercial-in-confidence status.

You should also note that this EPBC Act approval does not affect obligations to comply with any other laws of the Commonwealth, state or territory that are applicable to the action. Neither does this approval confer any right, title or interest that may be required to access land or waters to take the action.

The Department has an active audit program for proposals that have been referred or approved under the EPBC Act. The audit program aims to ensure that proposals are implemented as planned and that there is a high degree of compliance with any associated conditions. Please note that your project may be selected for audit by the Department at any time and all related records and documents may be subject to scrutiny. Information about the Department's compliance monitoring and auditing program is enclosed.

I have also written to the following parties to advise them of this decision:

State authority	Queensland Department of Environment and
	Science

If you have any questions about this decision, please contact the project manager, s. 22(1)(a)(ii) s. 22(1)(a)(ii) by email to s. 22(1)(a)(ii) @awe.gov.au, or telephone (s. 22(1)(a)(ii) and quote the EPBC reference number shown at the beginning of this letter.

Yours sincerely

Kim Farrant
Assistant Secretary
Environment Assessments Queensland and Sea Dumping Branch
Department of Agriculture, Water and the Environment
November 2020





EPBC Ref: 2019/8539

Mr Chris Loveday
Director
Impact Assessments and Operational Support
Department of Environment and Science
GPO Box 2454
Brisbane QLD 4001

Dear Mr Loveday

### Decision on approval Residential Development, 357 Ripley Road, Ripley, Queensland

I am writing to you in relation to the proposal by HB Doncaster Pty Ltd to develop a residential subdivision and associated infrastructure at 357 Ripley Road, Ripley, Queensland.

I have considered the proposal in accordance with Part 9 of the *Environment Protection and Biodiversity Conservation Act 1999* (EPBC Act) and have decided to grant an approval HB Doncaster Pty Ltd. A notice of my decision is attached for your information.

If you have any questions about this decision, please contact the project manager, s. 22(1)(a)(ii) s. 22(1)(a)(ii), by email to s. 22(1)(a)(ii) @awe.gov.au, or telephone s. 22(1)(a)(ii) and quote the EPBC reference number shown at the beginning of this letter.

Yours sincerely

Kim Farrant
Assistant Secretary
Environment Assessments Queensland and Sea Dumping Branch
Department of Agriculture, Water and the Environment
November 2020


































s. 47C(1)		





s. 22(1)(a)(ii) Document 1J

**From:** Species Policy

**Sent:** Wednesday, 23 September 2020 4:04 PM

**To:** s. 22(1)(a)(ii)

Cc: s. 22(1)(a)(ii) ; s. 22(1)(a)(ii); Species Policy; Environment Protection

Subject: Residential Development, 357 Ripley Road, Ripley, Qld (EPBC 2019/8539) Request

for stat doc check [SEC=OFFICIAL]

Hi s. 22(1)(a)(ii)

On behalf of the Protected Species and Communities Branch, I confirm that we are not anticipating any changes to the documents relating to the threatened species and ecological communities identified by EAD in the email below in the coming six weeks.

Please note that PSCB has not re-checked whether the correct documents are present or that the citation information is correct.

Regards, s. 22(1)(a)(ii

#### s. 22(1)(a)(ii)

Assistant Director | Species Information and Policy Section | s. 22(1)(a)(ii)
Department of Agriculture, Water and the Environment | s. 47F(1)
PO Box 858 | CANBERRA ACT 2601
s. 22(1)(a)(ii)@awe.gov.au | awe.gov.au

From: S. 22(1)(a)(ii) <s. 22(1)(a)(ii)@environment.gov.au>

Sent: Wednesday, 23 September 2020 10:03 AM

To: Species Policy <SpeciesPolicy@environment.gov.au>

Cc: s. 22(1)(a)(ii) <s. 22(1)(a)(ii) @environment.gov.au>; s. 22(1)(a)(ii)

<s. 22(1)(a)(ii) @environment.gov.au>

**Subject:** RE: Residential Development, 357 Ripley Road, Ripley, Qld (EPBC 2019/8539) Request for advice on new listings, advices and plans [SEC=OFFICIAL]

Hi Species Information and Policy Section,

The proposed decision for Residential Development, 357 Ripley Road, Ripley, Qld (EPBC 2019/8539) is likely to be signed by the delegate soon.

I would be grateful if you could please advise on whether or not there are any new, revised or imminent conservation advices, recovery plans or threat abatement plans that may be relevant to this project.

I have reviewed the statutory documents report below, and can confirm the relevant statutory documents have been correctly identified for the listed threatened species and ecological communities.

The last check of SPRAT for new or revised conservation advices, recovery plans or threat abatement plans was done 23 September 2020.

Thanks

s. 22(1)(a)(ii)

From: s. 22(1)(a)(ii) <s. 22(1)(a)(ii) @environment.gov.au>

Sent: Tuesday, 22 September 2020 4:02 PM

**To:** s. 22(1)(a)(ii) <s. 22(1)(a)(ii) <u>@environment.gov.au</u>>

Cc: s. 22(1)(a)(ii) <s. 22(1)(a)(ii) @environment.gov.au>

Subject: Residential Development, 357 Ripley Road, Ripley, Qld (EPBC 2019/8539) Request for advice on new

listings, advices and plans [SEC=OFFICIAL]

Hi s. 22(1)(a)(ii)

The proposed decision for Residential Development, 357 Ripley Road, Ripley, Qld (EPBC 2019/8539) is likely to be signed by the delegate soon.

The project is located at Ripley, Queensland. Could you please provide advice as to whether or not there are any new, revised or imminent conservation advices, recovery plans or threat abatement plans that may be relevant to this project?

I've included below a list of the species and ecological communities which are likely to be significantly impacted by the project and the CAs, RPs and TAPs that have been considered in the decision.

The last check of SPRAT for new or revised conservation advices, recovery plans or threat abatement plans was done today (22 September 2020).

Let me know if you need anything else and if possible can you please let me know by the end of the week (25 September 2020)? I apologise for the short notice.

Thanks, s. 22(1)(a)

s. 47C(1)

s. 47C(1)

### s. 22(1)(a)(ii)

Environment Assessment Officer

Queensland South and Sea Dumping | Assessments Queensland and Sea Dumping Branch

Department of Agriculture, Water and the Environment

T: s. 22(1)(a)(ii) | + GPO Box 787, Canberra ACT 2601

E: s. 22(1)(a)(ii)@awe.gov.au

Please consider the Environment before printing this email

















s. 47F(1), s. 47G(1)(b) & s. 22(1)(a)(ii)
















Document 3

s. 22(1)(a)(ii)

s. 22(1)(a)(ii)

From: s. 22(1)(a)(ii) <s. 22(1)(a)(ii) @environment.gov.au>

Sent: Monday, 16 November 2020 5:03 PM

To: EPBC Monitoring <EPBCMonitoring@environment.gov.au>; Post Approval <PostApproval@environment.gov.au>

Cc: s. 22(1)(a)(ii) <s. 22(1)(a)(ii)@environment.gov.au>

Subject: PROJECT HANDOVER - Approved with conditions - [insert EPBC number and title] [SEC=OFFICIAL]

Hello,

I am writing in relation to the transfer of Residential Development, 357 Ripley Road, Ripley, Queensland **approved** with conditions on 9 November 2020.

Details of the project are provided in the completed Project Handover Form (attached)

If you have any questions please refer to the following officers.

#### **Primary Assessment Officer:**

Name: s. 22(1)(a)(ii) Email: s. 22(1)(a)(ii) @awe.gov.au

**Secondary Contact Officer:** 

Name: s. 22(1)(a)(ii) Email: s. 22(1)(a)(ii)@awe.gov.au

**Relevant Director:** 

Name: s. 22(1)(a)(ii) Email: s. 22(1)(a)(ii)@awe.gov.au

Kind Regards,

s. 22(1)(a)

### s. 22(1)(a)(ii)

**Environment Assessment Officer** 

Queensland South Assessments | Assessments Queensland and Sea Dumping Branch

Department of Agriculture, Water and the Environment

T: s. 22(1)(a)(ii) | + GPO Box 787, Canberra ACT 2601

E: s. 22(1)(a)(ii)@awe.gov.au

Please consider the Environment before printing this email

LEX-23228	EPBC PROJECT HANDOV	ER FORM	(FOR CONTROLLED ACTION DECISIONS ONLY)	155 Document 3A
Project Title: Residd	ential Development, 357 Ripley Road, Rip	oley, Qld		Project No: EPBC 2019/8539
Action:	The development of a residential subdivision and as			
	infrastructure at 357 Ripley Road, Ripley, Queenslan Act referral 2019/8539]	nd [See EPBC		
Region and Jurisdiction	Ripley, Qld			
Approval Holder, Address, Contact Details	s. 47F(1) Group Director HB Doncaster Pty Ltd 727 Collins Street DOCKLANDS VIC 3008			
- II / G	s. 47F(1)@hobee.com'			
Consultant/s Contact Details	s. 47F(1) , Saunders Havill Group, s. 47F(1) @sa	aundershavill.com		
Approval Date:	9/11/2020		Approval Expiry Dat	e: 31/12/2045
Scale and Nature of Impact:	Clearing of approximately 56 ha of Koala and Grey-heade	ed Flying-fox habita	at	
Controlling Provisions:	<ul> <li>□ - 12 and 15 A (World Heritage)</li> <li>□ - 15B and 15C (National Heritage values of a National h</li> <li>□ - 16 and 17B (Wetlands of international importance)</li> <li>⋈ - 18 and 18A (Listed threatened species and ecological</li> <li>□ - 20 and 20A (Listed Migratory Species)</li> <li>□ - 21 and 22A (Nuclear Actions)</li> </ul>	heritage place)	<ul> <li>□ - 23 and 24A (Commonwealth mar</li> <li>□ - 24B and 24C (Great Barrier Reef N</li> <li>□ - 24D and 24E (A water resource in</li> <li>□ - 26 and 27A (Commonwealth Land</li> <li>□ - 27B and 27C (Commonwealth her</li> <li>□ - 28 (Commonwealth actions)</li> </ul>	Marine Park) hpacted by CSG or large coal mining dev.)
SPIRE Links:	Approval Brief: 2019-8539 Approval-Decision-Brief  Approval Notice: 2019-8539 Approval-Decision Notice-Att C	Recommendation Offset Calculator Offset Justification	or (if applicable):	-8539 Proposed Approval- Proposed approval - Department offset

# CONDITIONS OF APPROVAL

**Protected Matter conditions relate to:** *Koala, Grey-headed Flying-fox – both vulnerable* s. 47E(d)

Are Profested Matters	s known to occur within the impact area?	YES (If yes, please specify the protected matters)	Koala	156
Do the conditions incl	ude avoidance and mitigation commitments?	YES (If yes, please specify the protected matters they relate to)	Koala	
Are management plar	s required for submission to post approvals?	NO	If yes, please provide detail	
Choose Plan Type	Expected submission timeframe: Select timeframe	Comments: Insert co	mments (if any)	Relevant Condition: Insert Condition No.
Choose Plan Type	Expected submission timeframe: Select timeframe	Comments: Insert co	mments (if any)	Relevant Condition: Insert Condition No.
Choose Plan Type	Expected submission timeframe: Select timeframe	Comments: Insert co	mments (if any)	Relevant Condition: Insert Condition No.
Choose Plan Type	Expected submission timeframe: Select timeframe	Comments: Insert co	mments (if any)	Relevant Condition: Insert Condition No.
Choose Plan Type	Expected submission timeframe: Select timeframe	Comments: Insert co	mments (if any)	Relevant Condition: Insert Condition No.
Choose Plan Type	Expected submission timeframe: Select timeframe	Comments: Insert co	mments (if any)	Relevant Condition: Insert Condition No.
Have any managemer	t plans already been approved for this project?	NO	If yes, insert SPIRE links and relevant Condition No.	
Have any managemer not yet been approve	it plans already been submitted for this project, but have d?	NO	If yes, insert SPIRE links and relevant Condition No.	

s. 47E(d)

APPROVAL HOLDER COMPLIAN	NCE HISTORY
--------------------------	-------------

Approval holder has previously referred under the EPBC Act:

Current approvals: NO If yes, specify EPBC No. 157

History of non-compliance: NO If yes, insert SPIRE link to intelligence report

**COST RECOVERY** 

Does cost recovery apply?

YES

Has the person proposing to take the action elected under s132B of the EPBC Act to provide an action management plan for approval?

OTHER CONSIDERATIONS

Please include any other relevant information here:

**ASSESSMENT SECTION DETAILS** 

Assessment Officer, Section, Branch: S. 22(1)(a)(ii) Queensland South Assessments, Assessments Queensland and Sea Dumping

**Date of Transfer:** 16/11/2020

**EMAIL TRANSFER FORM:** If project is a **Controlled Action (CA)** please complete and email this form to: <a href="mailto:post.approvals@environment.gov.au">post.approvals@environment.gov.au</a> and <a href="mailto:epbcmonitoring@environment.gov.au">epbcmonitoring@environment.gov.au</a>, and save a copy in the SPIRE project document set.

**Note:** The Post Approvals Section or relevant section of OoC will notify the assessment officer if a transfer meeting is required.

s. 47G(1)(b), s. 47F(1) & s. 22(1)(a)(ii)







EPBC Ref: 2019/8539

s. 47F(1)

Group Director
HB Doncaster Pty Ltd
727 Collins Street
DOCKLANDS VIC 3008

Dear s. 47F(1)

## Decision on approval Residential Development, 357 Ripley Road, Ripley, Queensland

I am writing to you in relation to your proposal to develop a residential subdivision and associated infrastructure at 357 Ripley Road, Ripley, Queensland.

I have considered the proposal in accordance with Part 9 of the *Environment Protection and Biodiversity Conservation Act 1999* (EPBC Act) and have decided to grant an approval HB Doncaster Pty Ltd. The details of my decision are attached. The proposal must be undertaken in accordance with the conditions specified in the approval.

I would appreciate your assistance by informing me when you start the action and who will be the contact person responsible for the administration of the approval decision.

Please note, any plans required as conditions of approval will be regarded as public documents unless you provide sufficient justification to warrant commercial-in-confidence status.

You should also note that this EPBC Act approval does not affect obligations to comply with any other laws of the Commonwealth, state or territory that are applicable to the action. Neither does this approval confer any right, title or interest that may be required to access land or waters to take the action.

The Department has an active audit program for proposals that have been referred or approved under the EPBC Act. The audit program aims to ensure that proposals are implemented as planned and that there is a high degree of compliance with any associated conditions. Please note that your project may be selected for audit by the Department at any time and all related records and documents may be subject to scrutiny. Information about the Department's compliance monitoring and auditing program is enclosed.

I have also written to the following parties to advise them of this decision:


Queensland Department of Environment and
Science

LEX-23228 163

If you have any questions about this decision, please contact the project manager, s. 22(1)(a)(ii) s. 22(1)(a)(iii) @awe.gov.au, or telephone s. 22(1)(a)(iii) and quote the EPBC reference number shown at the beginning of this letter.

Yours sincerely s. 47F(1)

Kim Farrant
Assistant Secretary
Environment Assessments Queensland and Sea Dumping Branch
Department of Agriculture, Water and the Environment
November 2020



EPBC Ref: 2019/8539

s. 47F(1)

Group Director
HB Doncaster Pty Ltd
727 Collins Street
DOCKLANDS VIC 3008

Dear s. 47F(1)

## Decision on approval Residential Development, 357 Ripley Road, Ripley, Queensland

I am writing to you in relation to your proposal to develop a residential subdivision and associated infrastructure at 357 Ripley Road, Ripley, Queensland.

I have considered the proposal in accordance with Part 9 of the *Environment Protection and Biodiversity Conservation Act 1999* (EPBC Act) and have decided to grant an approval HB Doncaster Pty Ltd. The details of my decision are attached. The proposal must be undertaken in accordance with the conditions specified in the approval.

I would appreciate your assistance by informing me when you start the action and who will be the contact person responsible for the administration of the approval decision.

Please note, any plans required as conditions of approval will be regarded as public documents unless you provide sufficient justification to warrant commercial-in-confidence status.

You should also note that this EPBC Act approval does not affect obligations to comply with any other laws of the Commonwealth, state or territory that are applicable to the action. Neither does this approval confer any right, title or interest that may be required to access land or waters to take the action.

The Department has an active audit program for proposals that have been referred or approved under the EPBC Act. The audit program aims to ensure that proposals are implemented as planned and that there is a high degree of compliance with any associated conditions. Please note that your project may be selected for audit by the Department at any time and all related records and documents may be subject to scrutiny. Information about the Department's compliance monitoring and auditing program is enclosed.

I have also written to the following parties to advise them of this decision:

Queensland Department of Environment and
Science

LEX-23228 165

If you have any questions about this decision, please contact the project manager, s. 22(1)(a)(ii) s. 22(1)(a)(iii) @awe.gov.au, or telephone s. 22(1)(a)(iii) and quote the EPBC reference number shown at the beginning of this letter.

Yours sincerely s. 47F(1)

Kim Farrant
Assistant Secretary
Environment Assessments Queensland and Sea Dumping Branch
Department of Agriculture, Water and the Environment
November 2020

Document 6

#### s. 22(1)(a)(ii)

2(1)(a)(ii)

From: s. 22(1)(a)(ii) <s. 22(1)(a)(ii) @environment.gov.au>

Sent: Monday, 9 November 2020 5:05 PM

To: s. 47F(1)@hobee.com

Cc: s. 47F(1) <s. 47F(1) @saundershavill.com>; s. 22(1)(a)(ii) <s. 22(1)(a)(ii) @environment.gov.au>

Subject: 357 Ripley Road, Ripley, Qld (EPBC 2019/8539) final decision [SEC=OFFICIAL]

Dear s. 47F(1),

I am writing to you in relation to your proposal for the Residential Development at 357 Ripley Road, Ripley, Qld (EPBC 2019/8539).

Please find attached letter and decision notice recording the proposed decision made by the delegate on 9 November 2020.

Please contact me on the details below if you have any questions.

Kind regards,

s. 22(1)(a

### s. 22(1)(a)(ii)

Environment Assessment Officer

Queensland South Assessments | Assessments Queensland and Sea Dumping Branch

Department of Agriculture, Water and the Environment

T: s. 22(1)(a)(ii) | + GPO Box 787, Canberra ACT 2601

E: s. 22(1)(a)(ii)@awe.gov.au

Please consider the Environment before printing this email

5. 22(1)(a)(ii) Document 7

#### s. 22(1)(a)(ii)

From: s. 22(1)(a)(ii) <s. 22(1)(a)(ii) @environment.gov.au>

Sent: Monday, 9 November 2020 5:06 PM

To: Chris.Loveday@des.qld.gov.au

Cc: s. 22(1)(a)(ii) <s. 22(1)(a)(ii)@environment.gov.au>

Subject: 357 Ripley Road, Ripley, Qld (EPBC 2019/8539) final decision [SEC=OFFICIAL]

Dear Mr Loveday,

I am writing to you in relation to the proposal for the Residential Development at 357 Ripley Road, Ripley, Qld (EPBC 2019/8539).

Please find attached letter and decision notice recording the proposed decision made by the delegate on 9 November 2020.

Please contact me on the details below if you have any questions.

Kind regards,

s. 22(1)(a)

### s. 22(1)(a)(ii)

Environment Assessment Officer

Queensland South Assessments | Assessments Queensland and Sea Dumping Branch

Department of Agriculture, Water and the Environment

T: s. 22(1)(a)(ii) | + GPO Box 787, Canberra ACT 2601

E: s. 22(1)(a)(ii)@awe.gov.au

Please consider the Environment before printing this email



EPBC Ref: 2019/8539

Mr Chris Loveday Director Impact Assessments and Operational Support Department of Environment and Science GPO Box 2454 BRISBANE QLD 4001

Dear Mr Loveday

## Decision on approval Residential Development, 357 Ripley Road, Ripley, Queensland

I am writing to you in relation to the proposal by HB Doncaster Pty Ltd to develop a residential subdivision and associated infrastructure at 357 Ripley Road, Ripley, Queensland.

I have considered the proposal in accordance with Part 9 of the *Environment Protection and Biodiversity Conservation Act 1999* (EPBC Act) and have decided to grant an approval HB Doncaster Pty Ltd. A notice of my decision is attached for your information.

If you have any questions about this decision, please contact the project manager, s. 22(1)(a)(ii) by email to s. 22(1)(a)(ii)@awe.gov.au, or telephone s. 22(1)(a)(ii) and quote the EPBC reference number shown at the beginning of this letter.

Yours sincerely s. 47F(1)

Kim Farrant
Assistant Secretary
Environment Assessments Queensland and Sea Dumping Branch
Department of Agriculture, Water and the Environment
November 2020

s. 22(1)(a)(ii) Document 8


s. 22(1)(a)(ii)


s. 47C(1) & s. 22(1)(a)(ii)

s. 22(1)(a)(ii)

s. 22(1)(a)(ii)

s. 47C(1) & s. 22(1)(a)(ii)





s. 47C(1)







